1 Better utilisation and transparency of bird data collected by powerline

2 companies

- 3 Esther F. Kettel^{1,2*}, Chris Thaxter¹, Steffen Oppel³, Andrew Carryer^{4,5}, Liam Innis⁵, James W. Pearce-
- 4 Higgins^{1,6}

- 5 **Corresponding author email: esther.kettel02@ntu.ac.uk*
- ⁶ ¹British Trust for Ornithology, The Nunnery, Thetford, Norfolk, IP24 2PU, United Kingdom
- 7 ²Nottingham Trent University, School of Animal, Rural & Environmental Sciences, Southwell,
- 8 Nottinghamshire, NG25 0QF, United Kingdom.
- 9 ³Royal Society for the Protection for Birds Centre of Conservation Science, The David Attenborough
- 10 Building, Pembroke Street, Cambridge, CB2 3QZ, United Kingdom.
- ⁴Climate Analytics, Ritterstraße 3, 10969 Berlin, Germany.
- ⁵Renewables Grid Initiative, Manfred-von-Richthofen-Straße 4, 12101 Berlin, Germany.
- 13 ⁶Department of Zoology, University of Cambridge, The David Attenborough Building, Pembroke Street,
- 14 Cambridge, CB2 3QZ, United Kingdom.

15 Highlights

•

- Powerline companies collect a range of data on bird mortalities and mitigation.
- The value of such data is widely recognised among stakeholders.
- Sharing of bird data among stakeholders will inform best mitigation practices.

19 Abstract

`

20 There is in an ongoing expansion of powerlines as a result of an increasing global demand for energy. Powerlines have the potential to negatively impact wild bird populations through collisions and/or 21 22 electrocution, and reducing bird powerline collision and electrocution risk is a priority for companies running high-voltage powerlines (known as Transmission System Operators (TSOs)). Most TSOs are 23 24 legally required to assess any potentially significant impacts via Enivronmental Impact Assessments, and so potentially collect a significant amount of data on the presence of species, species behaviour, and 25 observed mortality rates. The value of such data, if available, for reducing and preventing bird casualties 26 27 could be enhanced by increasing availability across TSOs and other decision-makers. We review the 28 extent to which the sharing of data is happening, and how the quality, scope and availability of bird data 29 collected by European TSOs could be improved, through use of a questionnaire and workshop with TSOs, 30 conservationists and academics. Sixteen European TSOs responded to the questionnaire and 30 31 stakeholders attended the workshop. There was wide recognition of the value of different types of data on 32 birds at powerlines, and a positive attitude to working together to share and enhance data across 33 stakeholders to achieve the shared goal of reducing bird mortalities. Key barriers to the sharing of data 34 included a lack of a centralised database, the lack of standardised methods to collect bird data and 35 concerns over the confidentiality of data and reports. In order to overcome these barriers and develop a 36 collaborative approach to data sharing, and ultimately inform best practice to reduce significant negative impacts on bird populations, we suggest a stepwise approach that (1) develops guidance around the field 37 methods and data to be collected for mitigation effectiveness and (2) shares meta-data / bibliography of 38 39 studies of powerline impacts / mitigation effectiveness for birds. In time, a more structured approach to 40 the sharing of data and information could be developed, to make data findable, accessible, interoperable 41 and reusable.

Keywords: Environmental Impact Assessment; bird electrocution; bird collision; human-wildlife conflict;
 mitigation; Transmission System Operators

44 **1. Introduction**

45 Worldwide there are thousands of kilometres of powerlines transporting generated energy from both 46 traditional (e.g. coal) and renewable sources (e.g. wind, solar, hydropower) to the end user. The global demand of electricity is predicted to grow at 2.1% per year to 2040, and so powerline networks are 47 expanding globally (International Energy Agency, 2019). When inappropriately designed, overhead 48 49 powerlines pose a collision and electrocution risk to certain bird species, leading to potentially detrimental effects on some avian populations (e.g. Schaub et al., 2010; Boshoff et al., 2011; Jenkins et 50 al., 2011). The likelihood of powerline-related mortality is dependent on species-specific factors such as 51 52 flight behaviour, aerodynamic capability, life-history strategies, sensory perception and morphological 53 features (Bevanger, 1994; Bernardino et al., 2018), with large-bodied species such as raptors, cranes and 54 storks particularly vulnerable to collision and electrocution (Janss, 2000; Rubolini et al., 2005). 55 Placement of powerlines on migratory pathways (Kirby et al., 2008) and in areas with important habitat 56 features (Garrido & Fernández-Cruz, 2003; Oppel et al., 2021a), as well as a number of powerline-57 specific factors such as the number of vertical wire levels, wire height (Bernardino et al., 2018) and the 58 design of pylons and poles (Lehman et al., 2007; Hernández-Lambraño et al., 2018) are also important 59 factors in the rate of bird mortalities.

60 In light of the dangers of poorly sited and/or designed powerlines to some avian populations, there is a 61 recognised need to mitigate against powerline collisions and electrocutions for conservation purposes and 62 to meet legislative requirements. Strategic Environment Assessments (SEA) and Environmental Impact 63 Assessments (EIA) are processes that aim to identify and mitigate any significant negative impacts on the environment and are legislative requirements in most countries. Mitigation to reduce significant negative 64 impacts on birds can be through careful planning of line design, burying powerlines underground, the 65 installation of wire insulation, perching deterrents and line-marking devices to reduce bird collisions and 66 67 electrocutions (Prinsen et al., 2012). Indeed, careful route planning and underground cabling are thought to be the most effective solutions in reducing or completely eliminating bird collisions and electrocutions 68 69 altogether, whilst line marking and other mitigation measures that are usually implemented post-70 construction have shown to reduce mortalities in most cases (Bernadino et al., 2018).

71 Bird collisions and electrocutions can have financial consequences for energy companies due to

72 disruptions to power supplies and costs associated with repairs, as well as financial costs and interruptions

to the consumers (Küfeoğlu and Lehtonen, 2015). As well as complying with national and international

regislation (European Commission, 2018), it is therefore in the company's interest to adopt the best

75 mitigation practices to maintain reputation and public acceptance.

76 A number of studies have examined mitigation design and effectiveness (e.g. Janss & Ferrer, 2001; 77 Barrientos et al., 2011; Barrientos et al., 2012; Sutherland et al., 2020) and a review of bird collisions 78 with powerlines found that research on this issue has advanced in recent decades (Bernardino et al., 79 2018). However, the authors of the review conclude that more scientific evidence is needed on what 80 powerline-specific factors are affecting bird collisions, to support recommendations of good practice to reduce bird collisions, and to understand the population-level impacts of induced mortality. Furthermore, 81 82 improved understanding of mitigation effectiveness and the scale of impacts is hampered by much of the 83 data on bird collisions being either unavailable and/or inaccessible to different stakeholders making

84 decisions on mitigation measures (Prinsen et al., 2012).

It is vital to engage the energy industry, including Transmission System Operators (TSOs; companies 85 86 responsible for controlling and operating transmission grids), in these issues to identify hotspots of high 87 avian mortality for mitigation and to understand the effectiveness of different mitigation options. 88 However, there is a danger that progress in this regard could be hampered by conflict - real or perceive between conservation NGOs, eager to highlight and reduce the risk of bird mortality, and industry 89 90 concerned about public perception and the cost of mitigation. Instead, approaches are required that 91 encourage dialogue between different interest groups (Redpath et al., 2013). One potential approach to 92 achieve this, whilst also informing decision making on mitigation measures, could be to bring together 93 data collected on bird presence, bird mortality and effectiveness of mitigation techniques by energy 94 companies in a systematic fashion, and through a single resource, so that best practices can be shared 95 widely between different stakeholders. Given the common goal of conservation organisations and electricity companies, sharing of data and subsequent application of measures is likely to be more 96 97 effective if stakeholders work collaboratively (D'Amico et al., 2018).

98 The power of such large-scale data collation is shown by work on collision risk vulnerability for birds and 99 bats at wind farms, where a global literature review and subsequent meta-analysis of collision mortality 100 rates of species identified the most vulnerable species, revealed hotspots of their occurrence and made 101 recommendations for mitigation at a global level (Thaxter et al., 2017). Whilst similar collision risk 102 approaches have been taken for powerlines at a regional or country level (e.g. Pérez-García et al., 2017; 103 Hernández-Lambraño et al., 2018; D'Amico et al., 2019), it could be valuable to undertake such 104 assessments across a wider, continental scale, particularly to inform decision-making in areas where 105 existing data and monitoring of birds and mitigation measures is low or inaccessible (Oppel et al. 2021b). Furthermore, issues of variable data quality, lack of standardisation of methods and reporting, lack of 106 107 availability of grey literature and lack of general sharing of information have been identified as 108 limitations in the context of wind energy mitigation (Fernández-Bellon, 2020) and are likely to show

parallels with the powerline sector. In order for such an international effort of data sharing to succeed,
companies that have access to bird data associated with powerlines must first be willing to collect and
share such data.

112 Here, through use of a questionnaire and workshop, we aim to assess (i) the type of bird data (e.g. fatalities, abundance, distribution etc.) collected by TSOs in Europe and (ii) the potential for wider 113 114 sharing of data among TSOs, and between non-governmental organisations (NGOs) and researchers. 115 Given the legislative requirements associated with the construction of powerlines, we expect to find that 116 most TSOs collect at least some data related to bird adundance, mortalities and mitigation effectiveness, 117 but are unsure of the scale and type of data collected. Due to the common goal of reducing impacts of powerlines on birds that likely exists between different stakeholders, we expect to find a willingness to 118 119 share data on risks and effective mitigation approaches, but recognise that there could be a number of 120 barriers to doing so, which we seek to identify to inform future work. Our study provides a first insight 121 into the potential for data and information sharing among TSOs and with other stakeholders on a 122 continental scale, to inform the development of future collaborative approaches to reduce the conflict 123 between bird conservation and energy transmission.

124 **2. Methods**

`

We used a combined questionnaire and workshop approach to undertake the audit in which a
questionnaire was circulated to a wide-range of participants and analysed, prior to a workshop at which
the results of the questionnaire analysis was presented and refined / discussed in more detail (PearceHiggins et al. 2017).

129 2.1 Questionnaire design

A questionnaire aimed at TSOs in Europe was designed to obtain information on the bird data collected 130 131 by the company or external contractors (e.g. ecological consultants). It was circulated in December 2018 132 and January 2019 to all 11 TSO members of the Renewable Grids Initiative (a collaboration between 133 TSOs and NGOs across Europe), as well as five other TSOs that have mutual partnerships and contacts 134 with the authors. The questionnaire contained 26 questions (see Supplementary Material 1) divided into 135 five sections: (1) reasons for data collection and partnerships with organisations, (2) collection of bird 136 collision/electrocution data, (3) collection of bird presence/abundance data, (4) making use of the data, 137 and (5) sharing the data.

The number of TSOs providing an answer to a specific option per question are presented and any
comments made by the respondents are summarised for each question. Respondents could often choose
more than one option for each question, so answers do not always sum up to the maximum number of

141 respondents answering each question.

142 2.2 Workshop

•

In April 2019 we held an interactive two-hour workshop in Brussels, Belgium, to gain further 143 understanding on the value of bird data and information, and potential ways of effectively sharing such 144 145 data. The participants were selected to include a mix of stakeholders (TSOs, NGOs and Others (academic researchers and consultants)). The results from the questionnaire were presented at the workshop before 146 147 attendees were split into three mixed groups of 10 participants each and asked to undertake the following 148 tasks: (i) to review the value of collecting bird data, (ii) to understand the benefits of sharing data to 149 different stakeholders and (iii) to discuss potential ways of improving effective sharing of data. Feedback 150 from the workshop groups contributed to the ideas captured in the discussion, and more quantitative 151 results were derived from task two when each participant was asked to identify the importance of 152 different data types and topics both for them as stakeholders, and for sharing amongst the wider

153 community (Supplementary Table 1).

154 To test the extent that different stakeholders ranked the importance of data differently, we performed statistical analyses on the responses for the second aim of the workshop (understanding the benefits of 155 156 data sharing). Generalised Linear Models (GLM) were fitted with binomial error structures to test for 157 differences in what TSOs, NGOs and Others (as three stakeholder groups) thought were the most important data / information types and topics, in which the number of stickers placed by each stakeholder 158 type for each combination of data was modelled as a function of the total number of stakeholders in each 159 160 group. We tested for differences among the three groups of the workshop (which contained a mix of 161 stakeholders) to control for potential 'group' effects. We also tested for any interactions between the 162 terms (for example, if there was an observed difference in the importance of data types, the interactive term would test if this depended on the topic, such as electrocution or abundance). Analyses were 163 164 conducted in the statistical package SAS 9.4 (SAS Institute Inc., 2016).

165 **3. Results**

•

166 3.1 Questionnaire

- 167 Sixteen TSOs from across Europe responded to the questionnaire (Table 1), although four TSOs that
- 168 operate in Germany answered the questionnaire jointly, so there was a total of 13 questionnaire responses.

Table 1 Transmissions system operators, and the countries in which they operate, that responded to the questionnaire.

Transmissions System Operator (abbrv.)	Country of operation				
Austrian Power Grid (APG)	Austria				
Elia	Belgium				
Fingrid Oyj (Fingrid)	Finland				
Réseau de Transport d'Électricité (RTE)	France				
Amprion*	Germany				
50Hertz*	Germany				
Transnet BW*	Germany				
TenneT*	Germany				
Mavir	Hungary				
Terna Rete Italia S.p.A. (Terna)	Italy				
AS "Augstsprieguma tikls" (AST)	Latvia				
TenneT	The Netherlands				
Polskie Sieci Elektroenergetyczne S.A. (PSE)	Poland				
Redes Energéticas Nacionais (REN)	Portugal				
EirGrid	Republic of Ireland				
Swissgrid	Switzerland				

171 *answered jointly.

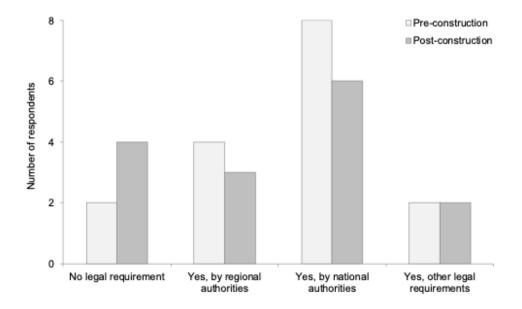
172 3.2 Reasons for bird data collection and partnerships with organisations

173 Two of the TSOs stated that they have no legal requirement to collect bird data by regional, national or

174 other authorities pre-construction of powerlines, and four stated that they have no legal obligation post-

175 construction. All others stated that they have some legal obligation to collect bird data (Fig. 1). Two

- 176 comments explained that the legal requirements for bird data collection depended on the scale (and
- 177 potential impact) of each project.



178

Fig. 1 The number of Transmission System Operators that had legal requirements to collect bird data
pre- or post-construction of powerlines at a regional, national or other level, and the number of TSOs

181 that had no legal requirements to collect bird data (total n = 13 TSOs). Note that some TSOs provided

182 *multiple answers*.

All but three TSOs stated that they have partnerships with NGOs to some capacity; over half (n = 7) had partnerships on a national level; two TSOs worked with NGOs at some sites on the ground, two involved NGOs as key stakeholders in decision-making and two work with NGOs in another capacity. Some TSOs appeared to have strong partnerships with multiple NGOs; for example, collaborating with different NGOs to develop collision-risk maps and to develop good-practice guidance. Some usually involved local and national NGOs when planning infrastructure and have worked with NGOs on specific scientific projects. One of the TSOs who said they have no involvement with NGOs stated that they plan on doing in the future and another stated that they involve NGOs if there are specific questions they may be able toadvise on.

192 3.3 The range of bird data collected by TSOs

`

193 Nine TSOs stated that they collect at least some bird mortality / injury data; four of these collected both 194 systematic (i.e. using a specific method as part of a monitoring programme) and opportunistic (e.g. when 195 there is a power outage) data, four collected data only systematically and one collected bird mortality data 196 only opportunistically.

197 One TSO stated that they have not collected data on bird presence/abundance but relied on existing

198 external data sources on bird presence/abundance for pre-construction consent. Nine TSOs used external

199 contractors to collect presence data for pre-construction consent and six for post-construction monitoring.

200 Seven TSOs stated that they had specific methods for observing birds during presence surveys. A variety

201 of methods were listed by the TSOs including line transects, point counts, vantage point counts, car

transects for specific bird groups (e.g. bustards), nest box observations and radar-monitoring.

203 3.4 Making use of bird data

The majority (*n* = 11) of the 13 TSOs stated that they have modified, replaced or re-designed infrastructure in some way based on their bird data, with nine stating that they deployed bird diverters on existing lines, and two that they placed markers on lines based on predictions of where there will be higher collision risks. Five TSOs stated that, before construction, route planning might be adjusted in higher risk areas. Eight of the 11 TSOs that answered the question have an inventory of their modifications and all knew how many pylons or km of powerlines have been modified.

210 3.5 Sharing of bird data

211 Just over half of TSOs that answered stated that they have not shared bird mortality/injury, bird presence, or data on location of bird deflectors with NGOs (Table 2). Four TSOs stated that they shared mortality 212 213 data and data on location of bird deflectors with NGOs, and five stated that they shared bird presence 214 data. Over half of TSOs stated that they have not shared any of the types of data with other power 215 companies. Most sharing was not to fulfil legal requirements (Table 2). One TSO has in the past shared large amounts of bird presence data to the 'open data' section on their website – the data were collected as 216 217 part of a project with a local NGO and the data are now publicly available. This TSO is moving towards 218 an open-data approach in relation to their bird presence data. Another TSO shared their data as part of a 219 collaborative programme with a university.

- **Table 2** The number of Transmission Systems Operators to share bird and/or mitigation data with NGOs,
- 221 other power companies, government-run databases, or others, such as academics.

	Type of data shared										
	Bird mortality/injury data			Bird presence/abundance data			Where insulators, markers or bird deflectors have been installed				
	Q	Yes, as a legal requirement	Yes, but it is not a legal requirement	No	Yes, as a legal requirement	Yes, but it is not a legal requirement	No	Yes, as a legal requirement	Yes, but it is not a legal requirement		
NGOs	5	0	4	5	0	5	6	0	4		
Other power companies	7	0	1	6	0	2	6	0	3		
Government-run centralised database	7	2	0	5	3	2	5	2	1		
Other	0	0	1	1	0	2	2	0	1		

222

•

Two of the 12 TSOs that answered the question stated that effective sharing of bird data is already simple. 223 224 The most common concerns about effective data sharing were that there is no centralised database (n = 7), the lack of resources to do so (n = 6), and it is unclear who to share the data with (n = 5), or what data to 225 226 share (n = 4; Fig. 2). Some TSOs also stated that their data are confidential (n = 4), with one particularly 227 emphasising this point in relation to endangered species. Two TSOs voiced concerns about commercial 228 interest or other reasons to prevent effective data sharing. For example, one respondent said that few birds 229 are affected by their powerlines, so sharing collision/electrocution data might be damaging for public 230 relationships.

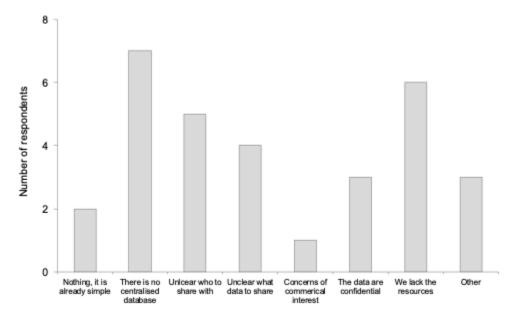


Fig. 2 The number of Transmission System Operators that provided different reasons for the prevention of effective sharing of bird data (total n = 12, note that multiple reasons could be provided by each respondent).

Seven of the 12 TSOs that answered the question said that a centralised database would help to inform their decision making on reducing bird interactions with powerlines, whilst the other five said such a database would not. Five respondents suggested that a centralised database would not be useful because data concerning bird-powerline interactions are localised and/or may not be relevant to other countries, although one TSO suggested that sharing would be useful for the most vulnerable species. A common requirement suggested in the comments was that methods should be standardised in order for the data to be comparable.

Two TSOs said they would be willing, and six potentially willing, to share their data with a centralised
database. The five TSOs that said they would not be willing justified this with a range of reasons; they
have no data to share, data on sensitive species are confidential, there is no recognisable benefit or need,

or that data are already shared with a national database.

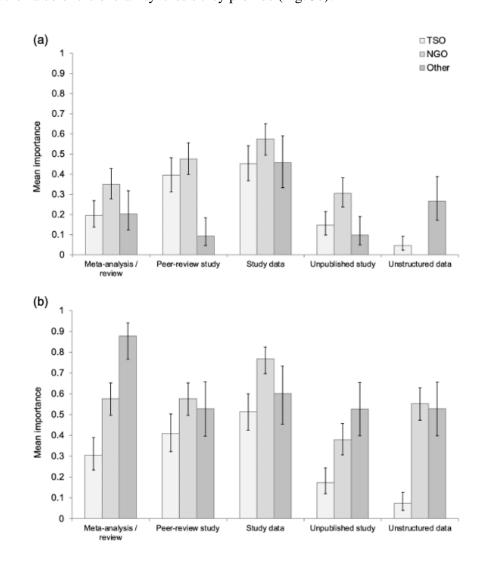
Six of the 10 TSOs that answered the question about financing a centralised database said that industryshould finance such a database; six said that government agencies should and two said that NGOs should.

248 3.6 Workshop

249 The importance of different data types varied significantly between stakeholders and whether they

250 considered the data important for sharing, or for their own operations (significant 3-way interaction χ^2_8 =

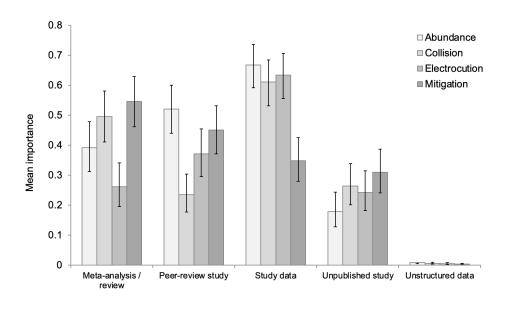
251 23.17, P = 0.003; Fig. 3). Raw field-collected data from specific studies were most important to NGOs in 252 order to understand the impacts on particular species. Most other types of data were less important, 253 although the importance of peer-reviewed studies did not differ significantly from field-collected data (Fig. 3a). More than 50% of NGO representatives found it important to share study data, but also found 254 255 unpublished reports, peer-reviewed literature and meta-analyses important to share, albeit significantly 256 less so (Fig. 3b). Raw field-collected data from specific studies and peer-reviewed studies were 257 significantly more important to TSOs than other forms of data, although at least 40% also wanted access to the results of literature reviews and meta-analysis to understand the best available evidence on impacts 258 259 and mitigation potential (Fig. 3a). Similar preferences were expressed by TSOs for data sharing (Fig. 3b). Other stakeholders also wanted access to study data more than other forms of data (Fig. 3a), but thought it 260 important to share all forms of data and information, particularly meta-analysis and literature reviews, 261 262 recognising the value of the overall synthesis they provide (Fig. 3b).



263

Fig. 3 Predicted importance (proportion of each stakeholder listing data type as important) of different
data types to different stakholders for (a) themselves and (b) for sharing. Predicted importance ± SE
derived from binomial error GLM (see methods).

There was however no significant difference between stakeholders and the importance of different topics 267 of data for the stakeholder or for sharing (2-way interaction $\gamma^2_6 = 6.66$, P = 0.35). However, there was 268 significant variation between the types of data and the topic of data (significant 2-way interaction χ^2_{12} = 269 30.60, P = 0.002; Fig.4). Thus, there was consistency between stakeholders, and between sharing and 270 271 importance to them, in terms of the types of data that are important. The most important data (supported 272 by more than 50% of individuals) were, therefore: (i) study data on the impacts of powerlines on 273 abundance, collision and electrocution, (ii) published studies on the impacts of powerlines on abundance, 274 electrocution and mitigation effectiveness and (iii) the results of literature reviews and meta-analysis on 275 the success of mitigation (Fig. 4). The greatest interest in study data was to document impacts of 276 powerlines on the abundance, collision and electrocution of birds, which significantly contrasted with a 277 keenness in other forms of data for these impacts. Conversely, the greatest interest in the data on 278 mitigation was from meta-analyses and reviews, demonstrating a lack of knowledge about the likely 279 effectiveness of mitigation which all stakeholders would value robust evidence about.



280

Fig. 4 Predicted importance of different data sources (meta-analysis, peer-review etc) for the different
types of data (bird abundance, collision, etc.). Predicted importance ± SE derived from binomial error
GLM (see methods).

284 **4. Discussion**

Through use of a questionnaire and workshop, we assessed the scope and quality of bird data and the
potential for wider sharing of data among TSOs, non-governmental organisations (NGOs) and researchers
to inform environmental management decisions around powerline infrastructure across Europe.

Whilst the majority of European TSOs collect at least some data on bird presence and/or mortalities at powerlines to inform environmental management decisions, it is clear from our results that the amount of data and frequency of collection differs among companies. Unless the data are collected for a specific scientific purpose (e.g. as part of a specific study) or where powerlines are situated in a particularly birdsensitive location, monitoring is undertaken relatively infrequently. Most TSOs have some form of partnerships with NGOs, with some already collaborating in academic research through data collection, financial support and/or guidance, leading to peer-reviewed publication (e.g. Panuccio et al., 2018;

D'Amico et al., 2019; Moreira, 2019), and this tends to be where the most intensive data are collected.

296 *4.1 Importance of certain data*

Our results demonstrate that there was interest in the results of peer-reviewed studies being made more available and accessible (Fig. 3), particularly recognising the particular stamp of quality assurance that peer-review provides. Lack of access to peer-reviewed scientific articles by environmental management decision makers is not a new issue (e.g. Pullin et al., 2004) and may be addressed by collating only the summaries and key messages from papers, as has been achieved more broadly by Sutherland et al. (2020).

302 The provision of raw data and unpublished reports (or 'grey literature'), such as EIA reports, was 303 particularly valued by NGOs and discussions suggested that making such unpublished reports available 304 could provide an important forum to identify and address particular issues and to build trust between 305 environmental management decision makers. Indeed, data from some internal reports provided by TSOs 306 have already been utilised in peer-reviewed meta-analyses (e.g. Barrientos et al., 2018) and may therefore 307 provide an important source of information to prioritise and inform future conservation efforts around 308 powerlines, if made more widely available. The high value associated with the provision of study data, 309 particularly for NGOs (Fig. 3), was to identify areas where powerlines were having high impacts on bird 310 populations. Many TSOs collect such data, although much of these data are not systematic. TSOs are concerned about the reputational risk from making data and results of studies of powerline impacts more 311 available, whilst NGOs are keen that such data are used to inform conservation solutions. This poses an 312 313 apparent dilemma, which is not surprising given the plethora of human and environmental factors 314 concerned with environmental management. However, the fact that many TSOs already collaborate

effectively with NGOs and academic groups provides evidence that effective collaboration and working
between different stakeholders to address the issues of avian mortality associated with transmission lines
is possible.

There was a particular need for access to studies on mitigation effectiveness, with agreement that one of the critical uncertainties that remains is over the effectiveness of different line-marking approaches.

the critical uncertainties that remains is over the effectiveness of different line-marking approachesWhilst evidence is accumulating that line-marking is effective, the relative efficacy of different

321 approaches is not well understood (Bernardino et al., 2018). Data/articles used to inform the effectiveness

322 of different mitigation techniques was therefore flagged as one of the most important to capture, alongside

- 323 meta-analysis and review of the results of multiple studies to guide industry in the most effective
- 324 approaches to use.

•

325 SEAs and EIAs should ensure appropriate siting of powerlines in the early planning stages, which is one 326 of the most effective measures to reduce bird collisions (Bernadino et al., 2018). For a robust assessment, 327 these processes require quality information about the location and abundance of potentially vulnerable 328 species and habitats, as well as information on the movements and behaviour of birds, in order to identify 329 the most sensitive geographical areas. Sensitivity approaches, first developed in relation to wind energy 330 (e.g. Bright et al., 2008) are increasingly being applied to the environmental management of powerlines 331 (e.g. Pérez-García et al., 2017; Hernández-Lambraño et al., 2018; D'Amico et al., 2019). Not only do such sensitivity maps inform SEAs, potentially minimising the cost and difficulty of securing consent for 332 333 transmission line construction by avoiding the most sensitive areas, but they can also be used to prioritise 334 the monitoring and marking of existing transmission lines. Improving access to data on the occurrence, 335 abundance and movements of birds to inform SEAs and EIAs was identified as a high priority by the stakeholders at the workshop and should be one of the main foci of potential data sharing. This would 336 337 include increasing the availability of data from NGOs and other organisations involved in wider bird 338 monitoring, and also improve the flow of abundance and distribution data collected as part of EIAs and 339 other surveys, to more centralised data repositories to make them more openly available (see Pearce-340 Higgins et al. 2018).

These conclusions reflect the results of a recent review of renewable energy and biodiversity conservation that the use of spatial decision support tools, improved understanding on the impact of renewable energy and testing mitigation systems were required to evaluate different future scenarios (Agha et al., 2020). The availability of spatial data, particularly to inform multi-criteria decision-making, can be an important tool for achieving consensus in where renewable energy infrastructure should be sited (Hanssen et al., 2018), and is an important pre-requisite to minimise the conflict associated with renewable energy development (Bright et al., 2008); low rates of avian mortalities at UK wind farms probably result from
their avoidance of areas of high bird activity (Warren & Birnie, 2009). The monitoring of birds and their
interactions with renewable energy infrastructure is required to support meta-analyses of the cumulative

impacts of renewable energy infrastructure, regarded as a priority (Smith & Dwyer, 2016). The

351 recommendations of our workshop provide a way forward to fill these data gaps, which is especially

urgent in areas with rapidly increasing power networks (Puig et al., 2021).

4.2 Sharing of data and the creation of a centralised database

•

354 Although the idea of a centralised database for bird data was welcomed by around half of the TSOs, in order for this to be effective, the aims of data sharing should be made explicit and data sharing needs to 355 be made simple and cost-effective. We found that the most common barrier to effective data sharing was 356 357 that there is currently no centralised database (Fig. 2), suggesting that there would be support for such a 358 system if created and properly resourced. Although potentially slight, contributing to a centralised 359 database would take time and cost money, and these factors would need to be considered by TSOs. 360 However, for companies not already collecting large amounts of data and/or in partnership with other 361 organisations that store data, such as NGOs, a centralised database has the potential to archive data that 362 are not currently being stored in an accessible format.

For others, there is a stronger need for the development of more model-based products such as a
repository of sensitivity maps (e.g., Pérez-García et al., 2017; Hernández-Lambraño et al., 2018;
D'Amico et al., 2019), including interactive online mapping tools that identify sensitive areas on an
international scale as has been done for the wind energy sector (Migratory Soaring Birds Project, 2021).
Stakeholders could see the value developing tools like this, which would reduce the conflict between bird
conservation and transmission-line deployment. The two priorities are linked, as having a centralised
system where TSOs can input data that can be included in modelling studies might be an important

avenue to aid scientific research and ultimately reduce risk of population-level impacts on birds.

371 The lack of standardisation of methods to collect bird data was flagged as a key barrier in the collection

and sharing of data by the stakeholders. To address this deficiency, improved standardisation and

373 guidance of methods is suggested, as has been highlighted in the wind farm industry (e.g. Bernardino et

al., 2013; Fernández-Bellon, 2020). This would also help TSOs that are not yet sharing data with the

design of studies and database formats to ensure that they are transferable. We suggest that the FAIR

376 principles for scientific data management and stewardship (data being Findable, Accessible, Interoperable

and Resusable) could form a useful guide for development in this area (Wilkinson et al., 2016). The

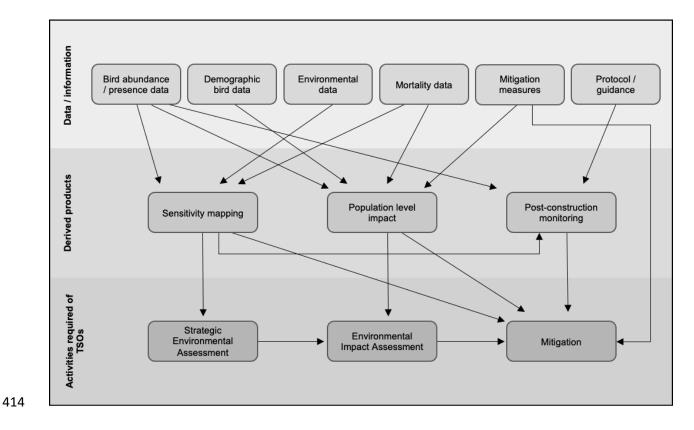
standardisation of methods, or at least appreciation that methods across studies are not standardised,should be recognised before attempted collation of data and information.

380 Confidentiality concerns were also highlighted as a barrier to sharing data, particularly in relation to data 381 on sensitive species as well as locations of pylons and lines. Similar concerns also applied to making unpublished reports available, given the potential risk of misrepresentation and adverse publicity relating 382 383 the environmental management decisions. A potential way forward would be to share meta-information 384 about studies and data that could be available across a trusted network of organisations. Similarly, a 385 bibliography of unpublished reports could be an alternative or complementary solution, with the potential 386 for those reports to then be requested within the network. This would enable data to be findable, accessible, and if supported with sufficient meta-data, reusable (Wilkinson et al., 2016). The main cost to 387 388 those contributing studies and data would be in ensuring that the meta-data were accurate and that studies 389 were properly archived. As well as improving information exchange and therefore increasing the 390 knowledge and information to inform the development of solutions to this conflict, this system would provide a relatively limited and safe space within which trust could grow among stakeholders. Such a 391 392 model of a centralised hub providing information about data and studies which could be made available 393 on request, is similar to one of the potential models by which citizen science biodiversity recording data, 394 which are also associated with challenges of data ownership and confidentiality, may be made more 395 openly available (Pearce-Higgins et al. 2018).

396 *4.3 Summary and Conclusions*

397 In summary, there is wide recognition of the value of different types of data and information on birds at powerlines, and a positive attitude to working together across TSOs, NGOs and other stakeholders, such 398 399 as academic researchers. Indeed, involving of a range of stakeholders when making environmental 400 management decisions, such as implementing best mitigation measures, is critical to ensure success 401 (Haddaway et al. 2017). There is a shared goal among stakeholders to reduce bird mortalities, whether it 402 be for conservation or economic reasons, which is a good foundation for addressing a significant humanwildlife conflict. The collection of a range of data related to bird ecology and demography, mitigation 403 404 measures and environmental data is imperative to inform what impacts powerlines have on populations 405 and how these impacts can be reduced, as conceptualised in Figure 5. Ultimately, sharing standardised 406 high-quality data may help to inform best mitigation practices, for example adopting the FAIR principles. However, in order for this to be achievable, a stepwise approach might be required to foster increased 407 408 data sharing and collaboration through time. This would require: (i) the development of guidance around 409 the field methods and data to be collected for EIAs and studies of impact and mitigation effectiveness, (ii)

- 410 the sharing of meta-data / bibliography of studies of powerline impacts / mitigation effectiveness to
- 411 increase the visibility of relevant studies being conducted, and (iii) a scoping study of the structure of data
- 412 and information already being collected and shared, as a first step to developing a cost- and time-effective
- 413 way of sharing data / information on a wide scale.



415 *Fig. 5* Conceptual framework for how data / information (top) informs derived products (middle) and
416 activities required of TSOs (bottom).

417 Author contributions

`

- 418 **Esther Kettel**: methodology, formal analysis, investigation, writing orginal draft, writing review and
- 419 editing, visualisation; **Chris Thaxter**: methodlogy, investigation, writing orginal draft, writing review
- 420 and editing; Steffen Oppel: methodology, writing review and editing; Andrew Carryer:
- 421 conceptualization, methodology, project administration, funding aquistition; Liam Innis: writing -
- 422 review and editing; James Pearce-Higgins: conceptualisation, methodology, formal analysis,
- 423 investigation, writing orginal draft, writing review and editing, visualisation, supervision, project
- 424 administration, funding acquisition.

425 **Declaration of competing interests**

- 426 The authors declare no competing financial interests or personal relationships that could influence the
- 427 work reported in this paper.

428 Acknowledgements

- 429 We thank everyone who participated in the survey and in the workshop, and particularly Luca Moiana,
- 430 Maeve Flynn, Pedro Fernandes, Ricardo Martins and Célcile Saint-Simon for taking the extra time to
- discuss their answers over the phone. Thanks also go to those who helped to distribute the questionnaire,
- 432 including Noa Steiner and Alice Collier.

433 Funding

This work was supported by a European Union LIFE program operating grant awarded to the RenewablesGrid Initiative.

436 **References**

`

437

- 438 Agha, M., Lovich, J.E., Ennen, J.R. & Todd, B.D. (2020) Wind, sun, and wildlife: do wind and solar
- 439 energy development 'short-circuit' conservation in the western United States? *Environmental Research*440 *Letters* 15: 075004
- 441 Barrientos, R., Alonso, J.C., Ponce, C. and Palacín, C. (2011) Meta-analysis of the effectiveness of
- 442 marked wire in reducing avian collisions with power lines, *Conservation Biology* 25: 893 903.
- 443 Barrientos, R., Martins, R.C., Ascensão, F., D'Amico, M., Moreira, F. and Borda-de-Água, L. (2018) A
- 444 review of searcher efficiency and carcass persistence in infrastructure-driven mortality assessment
- studies, *Biological Conservation* 222: 146 153.
- 446 Barrientos, R., Ponce, C., Palacín, C.A., Martín, B. and Carlos, J. (2012) Wire marking results in a small
- 447 but significant reduction in avian mortality at power lines: a BACI designed study, *PLoS One* 7: e32569.
- 448 Bernardino, J., Bevanger, K., Barrientos, R., Dwyer, J.F., Marques, A.T., Martins, R.C., Shaw, J.M.,
- Silva, J.P. and Moreira, F. (2018) Bird collisions with power lines: state of the art and priority areas for
 research, *Biological Conservation* 222: 1 13.
- 451 Bernardino, J., Bispo, R., Costa, H. and Mascarenhas, M. (2013) Estimating bird and bat fatality at wind
- 452 farms: a practical overview of estimators, their assumptions and limitations, *New Zealand Journal of*
- 453 *Zoology* 40: 63 74.
- 454 Bevanger, K. (1994) Bird interactions with utility structures: collision and electrocution, cause and
- 455 mitigating measures, *Ibis* 136: 412 425.
- 456 Boshoff, A.F., Minnie, J.C., Tambling, C.J. and Michael, M.D. (2011) The impact of power line-related
- 457 mortality on the Cape Vulture *Gyps coprotheres* in a part of its range, with an emphasis on electrocution,
- 458 *Bird Conservation International* 21: 311 327.
- 459 Bright, J., Langston, R., Bulman, R., Evans, R., Gardner, S. and Pearce-Higgin, J. (2008) Map of bird
- 460 sensitivities to wind farms in Scotland: A tool to aid planning and conservation, *Biological Conservation*
- **461** 141: 2342–2356.

- D'Amico, M., Catry, I., Martins, R. C., Ascensão, F., Barrientos, R. and Moreira, F. (2018) Bird on the
 wire: Landscape planning considering costs and benefits for bird populations coexisting with power lines,
- 464 *Ambio* 47: 650–656.

- 465 D'Amico, M., Martins, R.C., Álvarez-Martínez, J.M., Porto, M., Barrientos, R. and Moreira, F. (2019)
- 466 Bird collisions with power lines: Prioritizing species and areas by estimating potential population-level
- 467 impacts, *Diversity and Distributions* DOI: 10.1111/ddi.12903.
- 468 European Commission (2018) Guidance on Energy Transmission Infrastructure and EU nature legislation.
 469 European Commission, Brussels.
- 470 Fernández-Bellon, D. (2020) Limited accessibility and bias in wildlife-wind energy knowledge: A
- bilingual systematic review of a globally distributed bird group, *Science of the Total Environment* 7373:
 140238.
- Garrido, J.R. and Fernández-Cruz, M. (2003) Effects of power lines on a white stork *Ciconia ciconia*population in central Spain, *Ardea* 50: 191 200.
- 475 Haddaway, N.R., Kohl, C., Rebelo da Silva, N., Schiemann, J., Spök, Stewart, R., Sweet, J.B. and
- 476 Wilhelm, R (2017) A framework for stakeholder engagement during systematic reviews and maps in
- 477 environmental management, *Environmental Evidence* 6: 11.
- 478 Hernández-Lambraño, R. E., Sánchez-Agudo, J. Á. and Carbonell, R. (2018) Where to start?
- 479 Development of a spatial tool to prioritise retrofitting of power line poles that are dangerous to raptors,
- 480 Journal of Applied Ecology 55: 2685-2697.
- 481 International Energy Agency (2019) World Energy Outlook 2019. International Energy Agency, Paris.
- 482 Janss, G.F.F. (2000) Avian mortality from power lines: a morphologic approach of a species-specific
- 483 mortality, *Biological Conservation* 95: 353 359.
- Janss, G.F.E. and Ferrer, M. (2001) Avian electrocution mortality in relation to pole design and adjacent
 habitat in Spain, *Bird Conservation International* 11: 3 12.
- 486 Jenkins, A.R., Shaw, J.M., Smallie, J.J., Gibbons, B., Visagie, R. and Ryan, P.G. (2011) Estimating the
- 487 impacts of power line collisions on Ludwig's Bustards *Neotis ludwigii*, *Bird Conservation International*
- **488** 21: 303 310.

- 489 Kirby, J.S., Stattersfield, S.H., Butchart, S.H.M., Evans, M.I., Grimmett, R.F.A., Jones, V.R., O'Sullivan,
- 490 J., Tucker, G.M. and Newton, I. (2008) Key conservation issues for migratory land- and waterbird species
- 491 on the world's major flyways, *Bird Conservation International* 18: S49 S73.
- 492 Küfeoğlu, S. and Lehtonen, M. (2015) Interruption costs of service sector electricity customers, a hybrid
- 493 approach, International Journal of Electrical Power & Energy Systems 64: 588 595.
- 494 Lehman, R. N., Kennedy, P. L. and Savidge, J. A. (2007) The state of the art in raptor electrocution
- 495 research: A global review, *Biological Conservation* 136: 159-174.
- 496 Moreira, F. (2019) Love me, love me not: perceptions on the links between the energy sector and
- 497 biodiversity conservation, *Energy Research & Social Science* 51: 134 137.
- 498 Migratory Soaring Birds Project (2021) Soaring bird sensitive map [online]. URL:
- 499 https://migratorysoaringbirds.birdlife.org/en/sensitivity-map#gsc.tab=0 (accessed 17 March '21).
- 500 Oppel, S., Ruffo, A.D., Bakari, S., Tesfaye, M., Mengistu, S., Wondafrash, M., Endris, A., Pourchier, C.,
- 501 Ngari, A., Arkumarev, V., Nikolov, S.C., (2021a) Pursuit of 'sustainable' development may contribute to
- 502 vulture crisis in East Africa. *Bird Conservation International* in press.Oppel, S., Arkumarev, V., Bakari,
- 503 S., Dobrev, V., Saravia-Mullin, V., et al. (2021) Major threats to a migratory raptor vary geographically
- along the eastern Mediterranean flyway. *Biological Conservation*: 109277.
- 505 Panuccio, M., Agostini, N., Bogliani, G. and Dell'Omo, G. (2018) Migrating raptor counts: the need for
- sharing objectives and field protocols, and the benefits of using radar, *Bird Study* DOI:
- 507 10.1080/00063657.2018.1506423.

- 508 Pérez-García, J.M., DeVault, T.L., Botella, F. and Sánchez-Zapata, J.A. (2017) Using risk prediction
- 509 models and species sensitivity maps for large-scale identification of infrastructure-related wildlife
- 510 protection areas: the case of bird electrocution, *Biological Conservation* 210: 334 342.
- 511 Pearce-Higgins, J.W., Brown, D.J., Douglas, D.J.T., Alves, J.A., Bellio, M., Bocher, P., Buchanan, G.M.,
- 512 Clay, R.P., Conlkin, J., Crockford, N., Dann, P., Elts, J., Friis, C., Fuller, R.A., Gill, J.A., Gosbell, K.,
- 513 Johnson, J.A., Marquez-Ferrando, R., Masero, J.A., Melville, D.S., Millington, S., Minton, C., Mundkur,
- 514 T., Nol, E., Pehlak, H., Piersma, T., Robin, F., Rogers, D.I., Ruthrauff, D.R., Senner, N.R., Shah, J.N.,
- 515 Sheldon, R.D., Soloviev, S.A., Tomkovich, P.S. & Verkuil, Y.I. (2017) A global threats overview for
- 516 *Numeniini* populations: synthesising expert knowledge for a group of declining migratory birds. *Bird*
- 517 Conservation International 27:6-34

- 518 Pearce-Higgins, J.W., Baillie, S.R., Boughey, K., Bourn, N.A.D., Foppen, R.P.B., Gillings, S., Gregory,
- 519 R.D., Hunt, T., Jiguet, F., Lehikoinen, A., Musgrove, A.J., Robinson, R.A., Roy, D.B., Siriwardena,
- 520 G.M., Walker, K.J. & Wilson, J.D. (2018) Overcoming the challenges of public data archiving for citizen
- science biodiversity recording and monitoring schemes. *Journal of Applied Ecology* 55: 2544-2551
- 522 Puig, D., Moner-Girona, M., Kammen, D.M., Mulugetta, Y., Marzouk, A., Jarrett, M., Hailu, Y.,
- 523 Nakićenović, N. (2021) An action agenda for Africa's electricity sector. Science 373, 616-619.Pullin,
- 524 A.S., Knight, T.M., Stone, D.A. and Charman, K. (2004) Do conservation managers use scientific
- 525 evidence to support their decision-making? *Biological Conservation* 119: 245 252.
- 526 Prinsen, H.A.M., Smallie, J.J., Boere, G.C. and Píres, N. (2012) Guidelines on how to avoid or mitigate
- 527 impact of electricity power grids on migratory birds in the African-Eurasian region. AEWA Conservation
- 528 Guidelines No. 14, CMS Technical Series No. 29, AEWA Technical Series No. 50, CMS Raptors MOU
- 529 Technical Series No. 3, Bonn, Germany.

•

- 530 Redpath, S.M., Young, J., Evely, A., Adams, W.M., Sutherland, W.J., Whitehouse, A. et al. (2013)
- 531 Understanding and managing conservation conflicts. *Trends in Ecology & Evolution* 28: 100–109.
- 532 Rubolini, D., Gustin, M., Bogliani, G. and Garavaglia, R. (2005) Birds and powerlines in Italy: an
- assessment, *Bird Conservation International* 15: 131 145.
- SAS Institute Inc. (2016) SAS® 9.4 Language Reference: Concepts, Sixth Edition. Cary, NC: SAS
 Institute Inc.
- 536 Schaub, M., Aebischer, A., Gimenez, O., Berger, S. and Arlettaz, R. (2010) Massive immigration
- 537 balances high anthropogenic mortality in a stable eagle owl population: Lessons for conservation,
- 538 *Biological Conservation* 143: 1911 1918.
- Sutherland, W.J., Dicks, L.V., Ockendon, N., Petrovan, S.O. and Smuth, R.K. (2020) What Works in
 Conservation 2020f. Open Books Publishers. Cambridge, UK.
- Smith, J.A. & Dwyer, J.F. (2016) Avian interactions with renewable energy infrastructure: an update. *The Condor* 118: 411-423
- 543 Thaxter, C.B., Buchanan, G.M., Carr, J., Butchart, S.H.M., Newbold, T., Green, R.E., Tobia, J.A., Foden,
- 544 W.B., O'Brien, S. and Pearce-Higgins, J.W. (2017) Bird and bat species' global vulnerability to collision
- 545 mortality at wind farms revealed through a trait-based assessment, *Proceeding of the Royal Society B* 284:
- 546 20170829.

547 Warren, C.R. & Birnie, R.V. (2009) Re-powering Scotland: Wind Farms and the 'Energy or

•

- 548 Environment?' Debate. *Scottish Geographical Journal* 125: 97-126. DOI: 10.1080/14702540802712502
- 549 Wilkinson, M., Dumontier, M., Aalbersberg, I. et al. (2016) The FAIR Guiding Principles for scientific
- data management and stewardship. *Scientific Data* 3: 160018 https://doi.org/10.1038/sdata.2016.18